
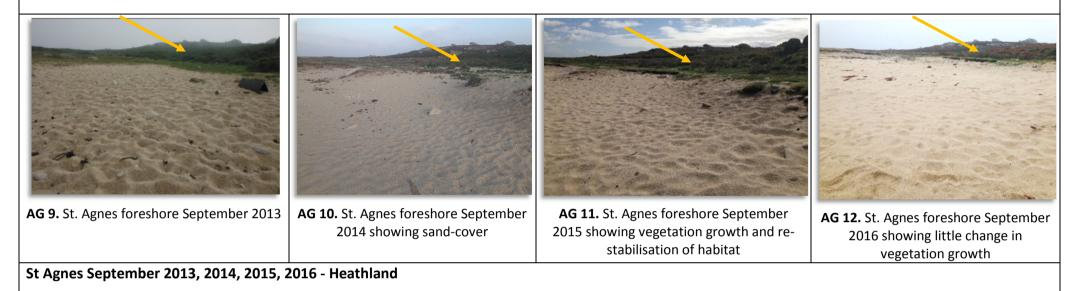

St Agnes




St Agnes September 2013, 2014, 2015, 2016 - Foreshore






St Agnes September 2013, 2014, 2015, 2016 - Scrub



<u>Gugh</u>

Gugh May 2013, 2014, 2015, 2016 – Heathland and scrub



Gugh May 2013, 2014, 2015, 2016 - Heathland



Gugh May 2013, 2014, 2015, 2016 - Scrub



Gugh September 2013, 2014, 2015, 2016 - Scrub



Gugh September 2013, 2014, 2015, 2016 – Scrub and foreshore



Gugh September 2013, 2014, 2015, 2016 - Foreshore

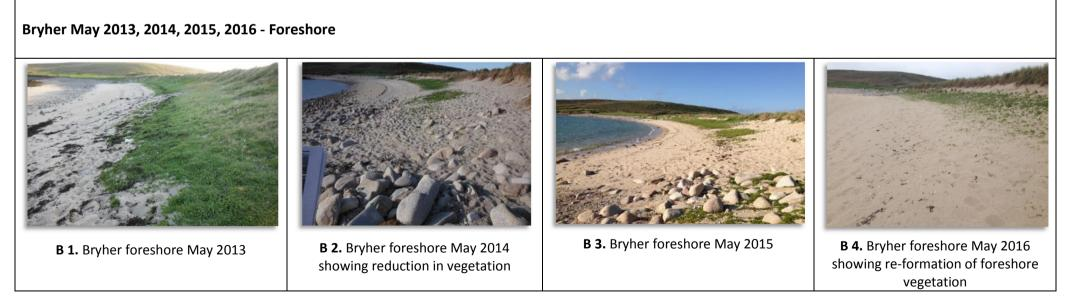





Gugh September 2013, 2014, 2015, 2016 – Coastal view




<u>Bryher</u>



Bryher May 2013, 2014, 2015, 2016 – Coastal grassland 1




Bryher May 2013, 2014, 2015, 2016 – Change in vegetation heights adjacent to stone wall



Bryher May 2013, 2014, 2015, 2016 – General island view



Bryher September 2013, 2014, 2015, 2016 - Scrub



Bryher September 2013, 2014, 2015, 2016 - Foreshore

| B 29. Bryher foreshore September 2013 | B 30. Bryher foreshore September 2014 showing sand coverage of foreshore vegetation | B 31. Bryher foreshore September 2015 showing scattered re-formation of foreshore vegetation | B 32. Bryher foreshore September 2016 showing some coverage and some reformation of foreshore vegetation |
|--|--|---|---|